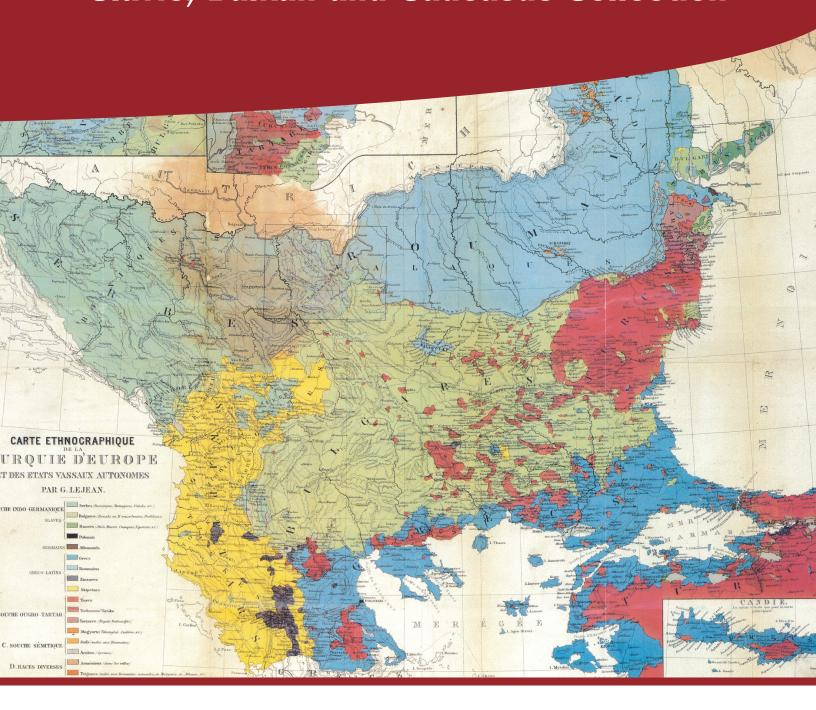
### **EAST VIEW**


# CAMBRIDGE ARCHIVE EDITIONS Slavic, Balkan and Caucasus Collection






Uncommon Information Extraordinary Places

### **Online and In Print**





### **KEY FEATURES OF ONLINE EDITIONS**

- Online collections mirror the print editions
- Unlimited institutional access
- OCLC MARC records
- Fully searchable catalogue
- Optimized database to help you create your own collections
- Optimized browsing by specific title or subject area

East View now offers the entire Cambridge Archive Editions collections of key British archival documents from the 18th – 20th centuries, in print or online.

#### **IN PRINT**

East View offers the complete print backlists of Cambridge Archive Editions. Inquire at books@eastview.com.

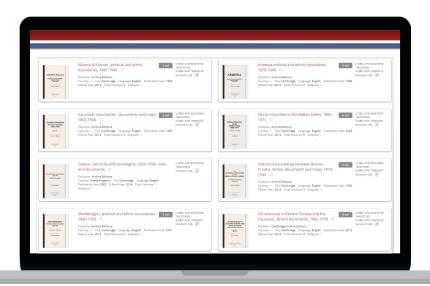
#### **ONLINE**

We are proud to offer today's researchers instant access to the trusted source material that they need, all in one searchable database. Our aim is to make available to libraries and scholars historical reference materials which otherwise would remain unknown, difficult to access, or fragmentary.

All of the original print volumes and accompanying maps are discoverable and useful as online editions via the East View e-book platform.

The full-image files have been loaded, along with metadata, to create one library resource holding hundreds of thousands of digitized pages of historically authentic facsimile documents, as well as numerous maps, on the national heritage and political development of many countries.

The material is particularly rich for the study of boundary formation, claims and disputes, allowing users to easily find unique insight in maps, government documents, and more.



### SLAVIC, BALKAN & CAUCASUS COLLECTION

### 39 volumes

11 TITLES



# Albania and Kosovo: Political and Ethnic Boundaries 1867–1946

1 volume, 1100 pages, and 1 map box; ISBN 9781852079109

Proposed Settlement of Albania.

Essential to unite within frontiers of Albania all territory forming single entity in according with Fourteen Points. Granted reasonable frontiers & initial measure of protection, Albanians will make rapid progress in the future (see Annex A.) Proposed frontiers (see Annexes B, C, D.) Proposals are designed to secure independence of Albania, to satisfy Italy's requirements, and allay apprehensions of Serbia and Greece. Clauses (see Annex E.) defining status of Albania in accordance with present principle (a) Gowt. under tutelage of League of Nations; Duke of Abruzzi to be High Commissioner. (b) Status of Valona, which is to form part of Albania, but may be leased by Italy-fer military purposes.

This two volume set of documents and maps provides the historical background appropriate to understanding the Balkan crisis. It makes available the essential historical texts and maps determining the formation of boundaries in the Kosovo region. Treaties, political reports and diplomatic correspondence have been selected from British government files to show the main historical developments in territorial relations between Albania, Kosovo, Serbia, Montenegro, Macedonia and Greece.

The collection begins with the rise of Balkan nationalism in the mid-nineteenth century, and ends with the provisional Government of Albania set up in 1944, turning away from its original close links with Yugoslavia, fearing Yugoslav expansionism, and seeking alliances with China and other Communist powers.

# Armenia: Political and Ethnic Boundaries 1878–1948

1 volume, 1000 pages; ISBN 9781852079550

"Now, the number of Abkhasians who have actually embarked on this occasion for Turkey amounts in reality to somewhat above 16,000. These are in the Petition set down for 1,500 families. Those remaining behind would, at the same rate of counting, give about 30,000 or 35,000 souls, but this, on the exactest information, is an exaggeration, the real quota falling somewhat under 20,000.

This collection of documents and maps provides scholars with an independent research publication whose primary aim is to illustrate key events, using material from British government archives, as markers in defining Armenian territory. These 70 years are crucial in the formation of the boundaries of what now constitutes the state of Armenia.

The "Armenian Question" came under international scrutiny with the rise of modern nationalism in the Armenian communities living in the Ottoman and Russian empires. Borders had always shifted to and fro on the territory inhabited by Armenians. What changed from the nineteenth century onwards was that the Armenians — despite being militarily and politically weak — now tried to set a political agenda of their own (ultimately, the creation of an independent Armenian state encompassing a large part of what they considered to be their historical homeland) and to gain the maximum from the rivalry of the Great Powers in Anatolia and the Transcaucasus.

# Bosnia, Croatia, Serbia: Historical Boundaries 1815–1945


1 volume, 700 pages, and 1 map box; ISBN 9781852079659



The purpose of this document collection is to establish from the historical record the diplomatic and cartographic background to the Balkan zone of territorial and ethnic conflict. The primary focus of the work is on the internal, i.e. the shared boundaries of Bosnia. Croatia and Serbia rather than on their relationships with states on their outer periphery. The Editor has sought to provide documentary evidence at the main watersheds of history between the end of the Napoleonic era and the end of the Second World War. Since then, as Tito's régime established itself, the international community has been able to gain few documentary traces of internal Yugoslav administration. This publication offers, therefore, a survey of the great imperial shift of the Balkan territories in the nineteenth century, from the Ottoman to the Austro-Hungarian Empire, and of the creation of the twentieth century kingdom, subsequently the republic, of Yugoslavia. Text and maps support each other closely.

# Caucasian Boundaries: Documents and Maps 1802–1946

1 volume, 928 pages, and 1 map box; ISBN 9781852079604



This collection of key documents provides background information on present-day conflicts in the Caucasian region, and includes historical maps from British, French, German, Russian and Ottoman sources.

The aim of this work is to depict the evolution of major boundaries of Transcaucasia and the Northern Caucasus as measured and agreed by the international community at certain historic watersheds. Through extensive research into diplomatic and military records of the British government, we have attempted to trace descriptions of recognised frontiers and boundaries. The documents, used in conjunction with the map box, will depict evolving geopolitical claims of the key states of Armenia, Azerbaijan, Georgia and North Caucasia; but also territories such as Daghestan, Circassia, Kars, Elisavetopol, Abkhasia, Kouban, at times subsumed into the larger states, are covered.

# Ethnic Minorities in the Balkan States 1860–1971

6 volumes, 4400 pages, ISBN 9781840970357 Editor: B. Destani

	Catholics (Magyars, Ger- mans, Bunjevci, Sokci, Croats, Slovaks)(*).	Uniates (Ruth- enes).	Orthodox (Serbs, Rouma- nians).	Protestants (Germans, Magyars, Slovaks).	Jews (mostly Magyar- ised).	Others.	Total
	35,343	38					
Baranja	 35,381		6,782	6,856	868	70	49,455
	449,038	12,180					
Backa	 461,218		159,916	98,668	14,064	1,251	785,11
	209,370	961					
Banat	 210,881		306,414	89,226	4,642	1,345	561,95
Total	 706,980		473,112	144,750	19,069	2,666	1,346,52

This new collection of documents has been brought together in an attempt to add a depth of understanding to consideration of the ethnic conflicts within the Balkan region over the last 150 years. It is wide-ranging in its coverage of the position and treatment of ethnic minorities within the Balkan states and beyond. Countries covered are: Albania; Bosnia and Herzegovina; Bulgaria; Croatia; Dalmatia; Greece; Kosovo; Macedonia; Moldavia; Montenegro; Romania; Serbia; Slovenia; Transylvania; Turkey; and, to some extent, the Austrian Empire. It will be discovered that within each state is a minority of some



kind with a degree of persecution formed against them, whether they be Jews, Magyars, Circassians, Muslims, Christians or former residents of a different country such as Greeks in Turkey or Albanians in Greece.

# Greece: Ethnicity and Sovereignty 1820–1994

1 volume: 56 pages of 4-colour maps and 446 pages of supporting text and facsimile documents, with index to all sections; ISBN 9781852078959

J. M. Wagstaff




A knowledge of the geographical dimension is fundamental to an understanding of how independent Greece came to be defined in terms of territory, how it actually grew in size and how its driving force, the Great Idea of uniting all 'Greeks' within one territorial state, was made reality.

Aimed at presenting diplomats, politicians and scholars with the cartographic and documentary material for reflecting on the development of Greece and the continuing controversies over its territory and sovereignty, the atlas contains material relevant to understanding not only the complex political problems in the wider Balkans but also the strained relationships between Greece and Turkey.

# Montenegro: Political and Ethnic Boundaries, 1840–1920


2 volumes, 1800 pages; ISBN 9781852079055 Editor: B. Destani, with an introduction by former President M. Djukanovic



The documents in this collection describe in detail the history of Montenegro, first as the independent principality and later as the sovereign state. There is extensive correspondence between the British Government in London, and the Embassy in Constantinople, and directly with Prince Nicholas in Cettigné; naturally a large proportion of the documents are concentrated around 1878. These documents form an invaluable first-hand research base for the study of this politically important state and in his introduction the former Montenegrin President Milo Djukanvic recommends this work to the research community as well as to the broader readership.

# Oil Resources in Eastern Europe and the Caucasus, 1885–1978

9 volumes, 6000 pages, and 1 map box; ISBN 9781840973150



The greatest currently anticipated source of petroleum is said to be in the Caspian Sea off Baku, but the Caucasus region has been exploited for oil for centuries, as have other smaller, but key fields in Roumania. Now that so many former Soviet satellite states, Azerbaijan and Roumania included, are independent territories, there is global involvement and interest in their development. Through these documents the history of the industry and business itself is depicted, but the involvement of European and overseas companies and governments in this field will serve also as a lens through which to focus on political relations with Russia, her successor state the USSR, and annexed territories.

These nine volumes depict the sustained interest, efforts and effectiveness of Great Britain in acquiring, and then defending, petroleum resources in a geo-political realm where it had neither legal standing nor political presence in the late 19th and early 20th century. Thereafter, they address its fight to obtain redress for those oil interests following the seizure by the USSR of numerous concessions and equipment after World War I, notably those in Roumania, and again after Allied oil denial policy during World War II, and the impact upon relations and trade in petrochemicals between eastern and western Europe. During the Cold War era and beyond, issues and shifts in international relations are depicted through the western European acquisition of Russian oil: Great Britain defied the USA in the late 1950s to end an embargo on Russian oil imports, and gradually began to resume trade with the USSR, thus marking the beginning of the end of the Cold War, and by the end of the 1970s perhaps even foreshadowing Perestroika.

# Proceedings of the Caucasian Archaeographical Commission, 1886-1904

1 volume, 956 pages, including 146 microfiche, c.14,000 docs in Russian and Persian; ISBN 9781852079758



A great part of the original Russian records have been lost through the ravages of time, war, accident and earthquake. But a unique collection of archive documents has been preserved, showing the consequences of conquest or annexation by the Russian Empire and details of the many boundaries which were established by Tsarist officials in the 18th and 19th centuries. At the direction of the Russian Governor-General in the Caucasus, the Archives of the Central Administration from 1802 to 1862 were gathered together and published between 1866 and 1904 in Tiflis (Tbilisi), Georgia: some 14,000 of the most important documents were published including many secret service reports about the situations in Turkey and Persia. A handlist of the contents, in English, has been prepared by staff at the Board of Scientific Editors in Tbilisi (Tiflis), Georgia as an aid to research.



### Soviet Union: Political Reports, 1917–1970

12 volumes, 9000 pages; ISBN 9781840970609

		CALENDAR
February	23,	25th anniversary of the Red Army and Navy.
March	3.	First communiqué on Stalin's illness.
	5.	Death of Stalin.
	5.	Death of the composer Prokofiev.
	7.	Statement by Central Committee of the Communist Party of the Soviet Union announcing appointment of Melenkov as Chairman of the Council of Ministers with Beria, Molotov, Bulganin and Kaganovich as first deputy Chairman. Marshal Voroshilov replaces Shvernik as Chairman of the Praesidium.
	14.	Death of President Gottwald of Czechoslovakia.
		$70\mathrm{th}$ anniversary of the death of Karl Marx.
	15.	Session of the Supreme Soviet of the U.S.S.R. confirming appointments made on the 7th March and the proposals for the amalgamation of certain Ministries.

These volumes cover the period from the beginning of 1917 to the end of 1970 during which the political landscape of Russia changed beyond recognition. Beginning with the dying days of Imperial Russia under Nicholas II, the last of the Romanov Tsars, Russia then saw revolution, civil war, the formation of the Union of Soviet Socialist Republics, the rule of Lenin followed by the dictatorship and purges of Stalin, the invasion of Russia by Nazi Germany, the period of the Cold War when the Soviet Union ruled much of Eastern Europe and threatened the rest, the era of de-Stalinisation under the rule of Krushchev and ending with the collective leadership of Brezhnev and Kosygin.

[Extract from Quarterly Report No. 54, 8 April 1953]: "A quarter which began with the 'doctor's plot', took in its stride Stalin's death and his succession by Malenkov and ended with Chouen-Lai's acceptance of the voluntary repatriation of Korean war prisoners, has claims to be historic. The apparent departure from attitudes which, while Stalin was alive, seemed immutable, is astonishing enough. But even more remarkable is that the process of change should have been initiated before he was cold in his grave and by men whom we still have no reason to suppose were not, while he was alive, anything but his devoted associates."

### Yugoslavia: Political Diaries, 1918–1965

4 volumes, 3200 pages; ISBN 9781852079505

2. The expulsion of Yugoslavia from the Cominform and the branding of Tito and his lieutenants as enemies of the Soviet Union and traitors to the cause of world communism was, I need hardly say, the outstanding event of the year. It may well prove to have been a turning-point not only in the history of Yugoslavia, but also in the history of the Communist movement as a whole. I have reported on numerous occasions and in some detail my views on the origins, progress and future possibilities of this momentous quarrel (see in particular my despatch No. 261 of 28th December). The strange contradictions of the present deadlock are aptly summarised in a cartoon which appeared in Punch shortly after the publication of the Cominform communiqué. This depicts Stalin and Tito facing each other from their windows across a narrow street. Stalin is exclaiming "Traitor!" to which Tito replies "Liar!" This is still in essence the situation at the end of the year. It was made plain from the start to the leaders of Yugoslavia that, so long as they persisted in their refusal to confess their quilt and

This important collection of British political reports on the former Yugoslavia will provide extensive historical background to modern developments and while the reports are written from the point of view of British diplomatic interest, the observations and judgements are largely balanced, and may contribute to a wider understanding of the political and ethnic heritage of the peoples and states of the former Yugoslavia. The material provides useful summaries of actual events, together with evaluations of their political significance.

The main series within the volumes comprises the diplomatic annual reports or reviews from Belgrade. The annual reports have been supplemented with special "situation reports", current events reports, personality reports, and weekly or fortnightly reports to provide continuity and to fill gaps.

### **About East View**

Since 1989, East View has been providing high-quality information products and services in foreign languages and in English to a wide array of academic, commercial, and government customers throughout the world.

Cambridge Archive Editions imprint, formerly published by Cambridge University Press, became a part of East View Information Services in October 2021.

Under East View's management, the Cambridge Archive Editions portfolio will be expanded—and accelerated, with many new titles coming as continuations of series that have been providing value to scholars for many years.

East View is committed to sourcing uncommon information from extraordinary places. Our expanded Asian offerings continue traditions started over three decades ago.

### **Contact and Pricing**

**COMPANY HEADQUARTERS** 

East View Information Services, Inc. 10601 Wayzata Boulevard Minneapolis, MN 55305 USA

Tel.: +1.952.252.1201

N. America Toll-free: (800) 477-1005

Fax: +1.952.252.1202

Email: General inquiries: info@eastview.com

facebook.com/EastViewCompanies

twitter.com/EastViewPeeps

**RUSSIA** 

IVIS. Ltd.

Tel.: +7.495.777.6557 E-mail: sales@ivis.ru Website: http://www.ivis.ru/

**CHINA** 

Centre for Development of Contemporary Economic Information and Culture (CINFO)
Website: http://www.cinfo.net.cn

**JAPAN** 

Pacific Vision Corp. (PVC), Tokyo

Tel.: 03-6222-8757 E-mail: evis\_info@pvc.ip

